

CAMBIO



Making the metropolitan area accessible by bike (and more)











Area: 1.600 Km2

Population: 3.250.000 Density: 2.000/km2

Municipalities: 133

Métropole du Grand Paris



Area: 814 Km2

Population: 7.075.000

Density: 8.700/km2 Municipalities: 131

MAIN ADMINISTRATIVE FUNCTIONS

Territorial Planning and development

- coordination of municipalities
- tourism
- european funding programmes
- Environmental protection

Infrastructure planning and management

- metropolitan roads and bicycle paths
- high schools
- optical fiber service



more sustainable

less emissions creation of green corridors



fairer
equal and better
opportunities for all

The metropolitan area we want in the next future



safer

reducing road incidents

Making children, youth and elderly

more autonomous



healtier

increasing daily excersise integrated with commute



more productive

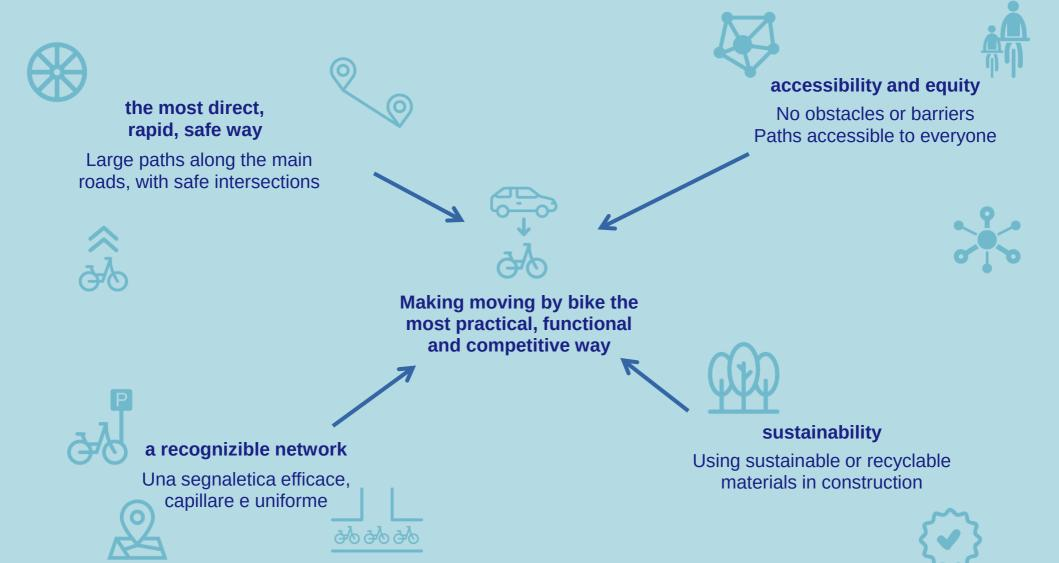
less congestion development of green economy







PLANNING AND CONSTRUCTION CRITERIA



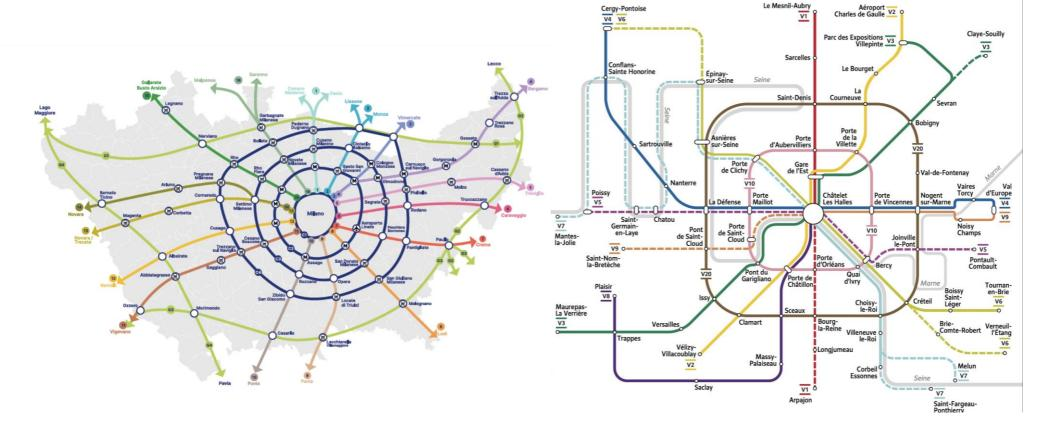








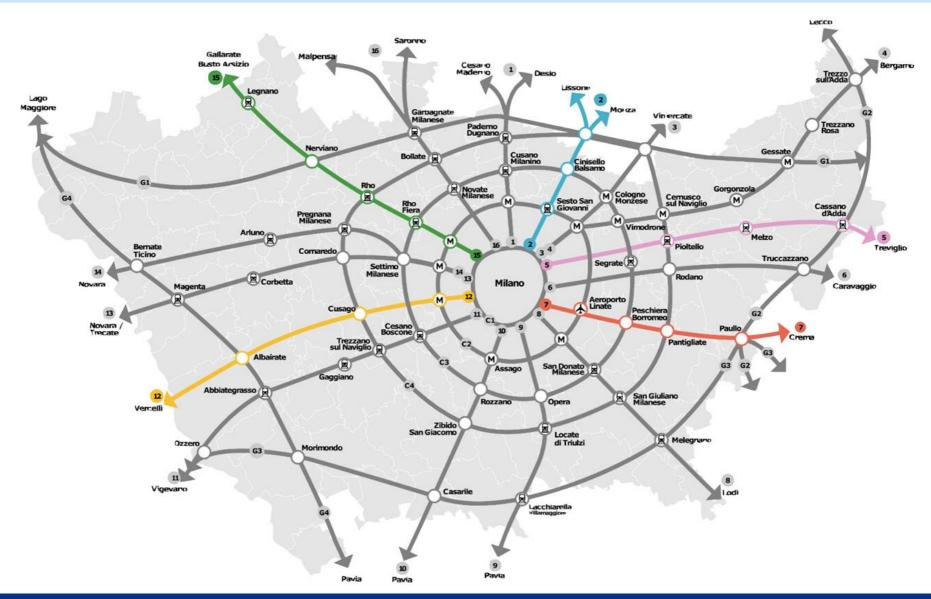


















MILANO – IDROSCALO FIRST SECTION OF LINE 6 (INAUGURATED ON JULY 2 2022)












Dealing with and connecting borderlands / no man's lands

Solving longtime issues



Improving communities



Cambio

L'area metropolitana sempre più a portata di bicicletta

